

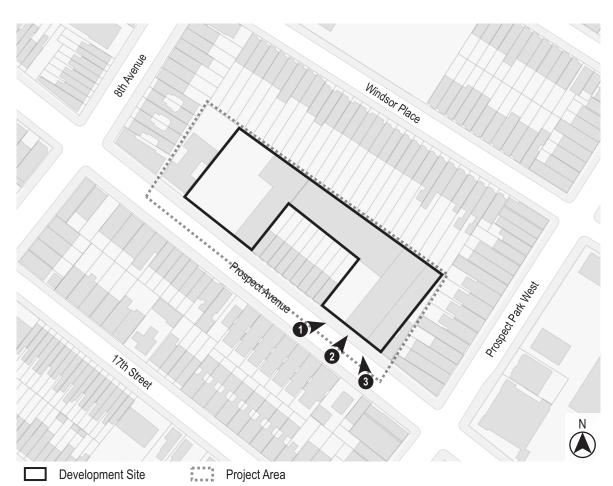
1. View of the Development Site facing east from Prospect Avenue.



3. View of the Development Site facing north from Prospect Avenue.



2. View of the Development Site facing northeast from Prospect Avenue.



Urban Cartographics Photographs Taken on April 25, 2023



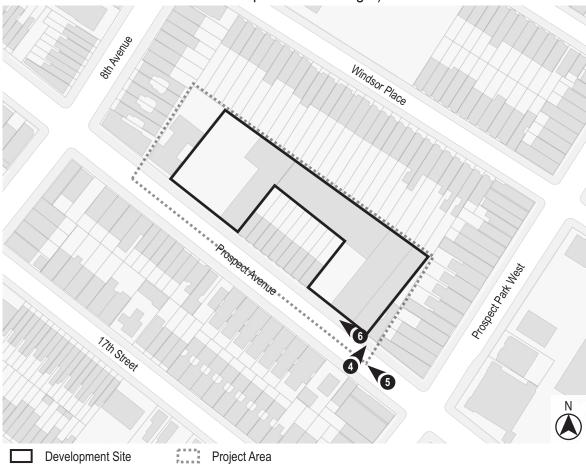
4. View of the Project Area facing northeast from Prospect Avenue (Development Site at left).



6. View of the sidewalk along the north side of Prospect Avenue facing northwest (Development Site at right).



5. View of Prospect Avenue facing northwest (Project Area and Development Site at right).





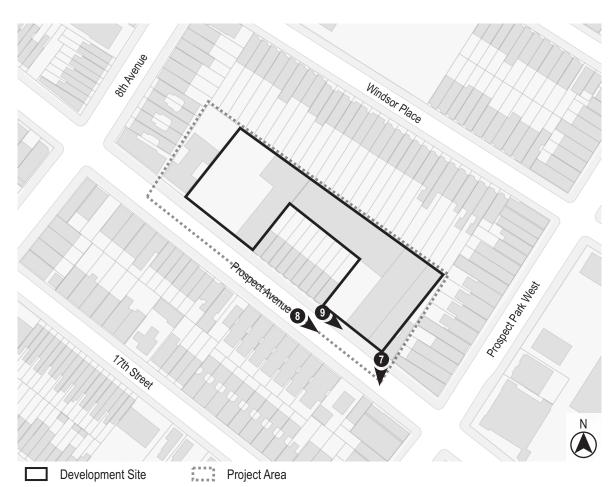
7. View of the south side of Prospect Avenue facing south from the Development Site.



9. View of the sidewalk along the north side of Prospect Avenue facing southeast (Development Site at left).



8. View of Prospect Avenue facing southeast (Development Site at left).



Urban Cartographics Photographs Taken on April 25, 2023



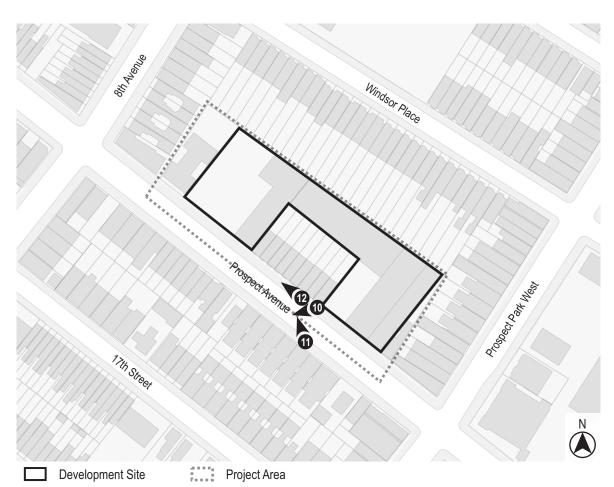
10. View of the south side of Prospect Avenue facing west from the Development Site.



12. View of the sidewalk along the north side of Prospect Avenue facing northwest (Project Area at right).



11. View of the Project Area facing northwest from Prospect Avenue.



Urban Cartographics Photographs Taken on April 25, 2023



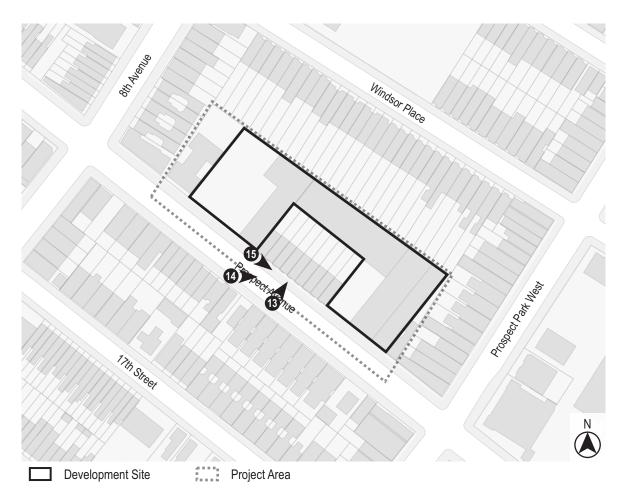
13. View of the Project Area facing northeast from Prospect Avenue.



15. View of the sidewalk along the north side of Prospect Avenue facing southeast (Project Area at left).



14. View of the Project Area facing east from Prospect Avenue.



Urban Cartographics Photographs Taken on April 25, 2023



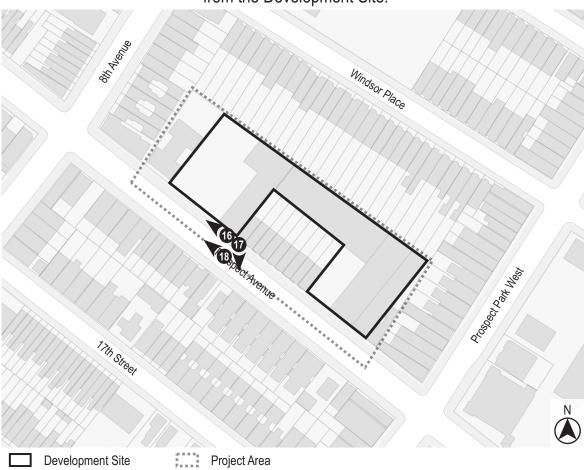
16. View of the sidewalk along the north side of Prospect Avenue facing northwest (Development Site at right).



18. View of Prospect Avenue facing northwest (Development Site at right).



17. View of the south side of Prospect Avenue facing south from the Development Site.




Urban Cartographics Photographs Taken on April 25, 2023



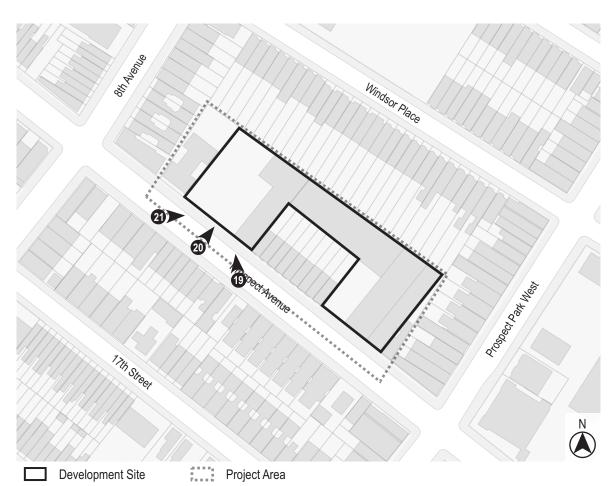
19. View of the Development Site facing north from Prospect Avenue.



21. View of the Development Site facing east from Prospect Avenue.



20. View of the Development Site facing northeast from Prospect Avenue.





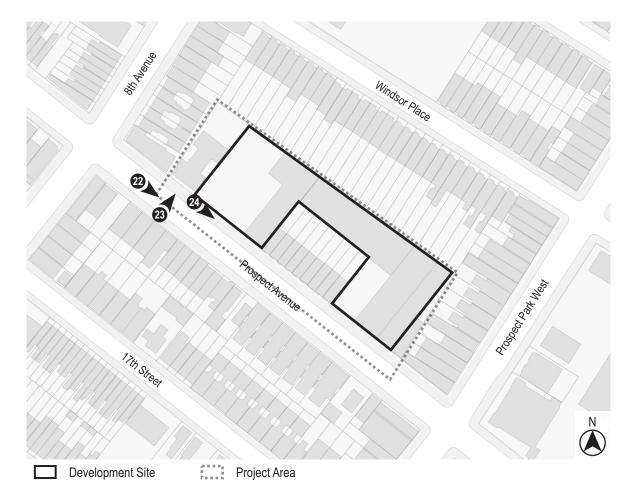
22. View of Prospect Avenue facing southeast (Development Site at left).



24. View of the sidewalk along the north side of Prospect Avenue facing southeast (Development Site at left).



23. View of the Project Area facing northeast from Prospect Avenue.



Urban Cartographics Photographs Taken on April 25, 2023



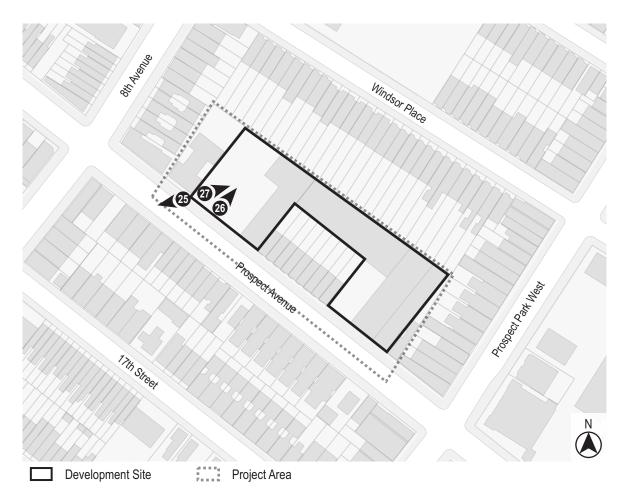
25. View of the south side of Prospect Avenue facing west from the Development Site.



27. View from within the Development Site facing east.



26. View from within the Development Site facing northeast.



Urban Cartographics Photographs Taken on April 25, 2023



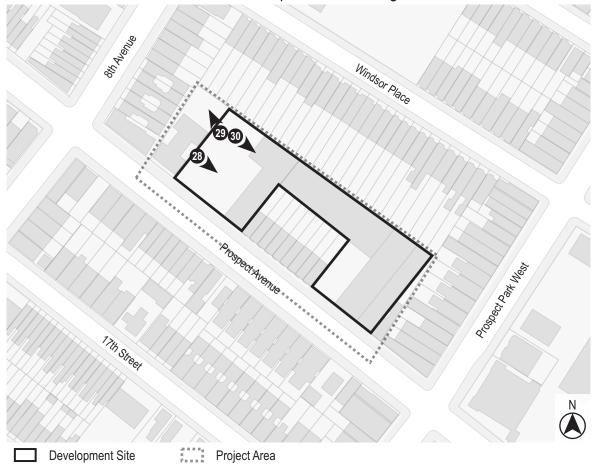
28. View from within the Development Site facing southeast.



30. View from within the Development Site facing southeast.



29. View of the rear of the apartment building in the Project Area from within the Development Site facing northwest.





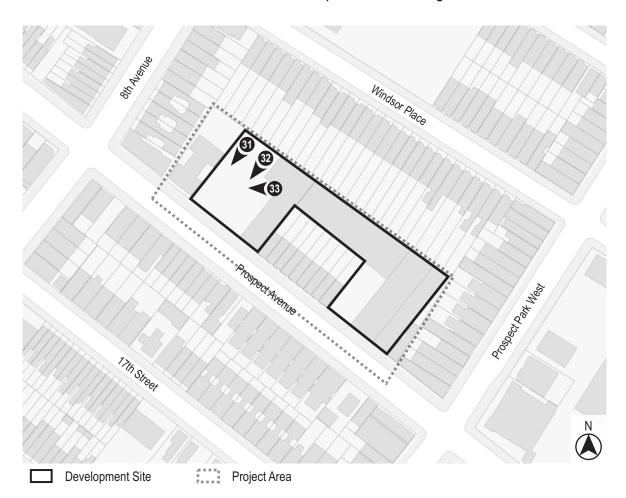
31. View from within the Development Site facing southwest.



33. View from within the Development Site facing west.



32. View from within the Development Site facing southwest.



Urban Cartographics Photographs Taken on April 25, 2023



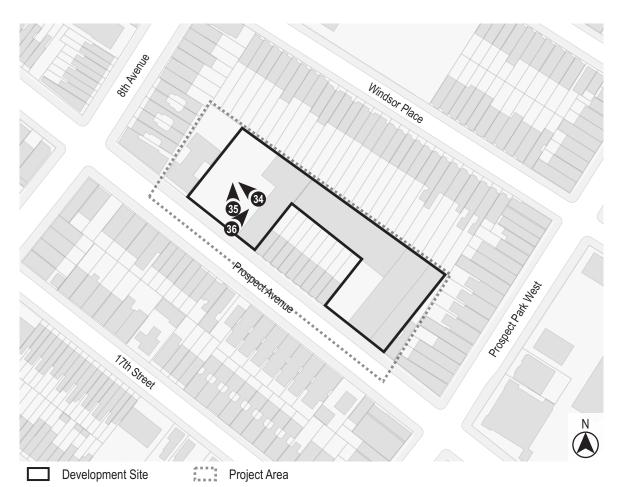
34. View from within the Development Site facing northwest.



36. View from within the Development Site facing northeast.



35. View from within the Development Site facing north.



Urban Cartographics Photographs Taken on April 25, 2023



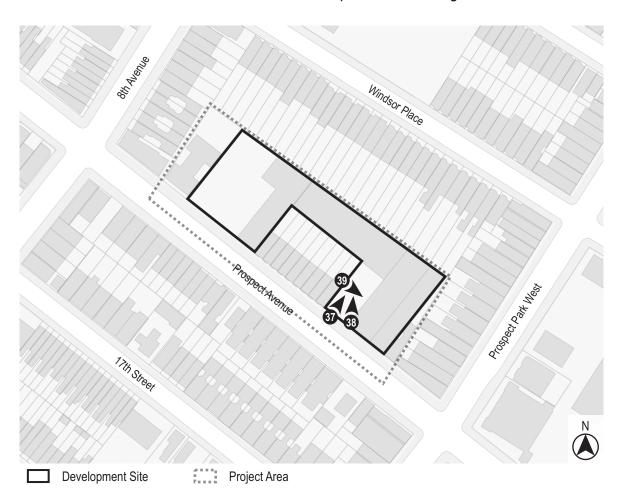
37. View from within the Development Site facing northeast.



39. View from within the Development Site facing southeast.



38. View from within the Development Site facing north.



Urban Cartographics Photographs Taken on April 25, 2023



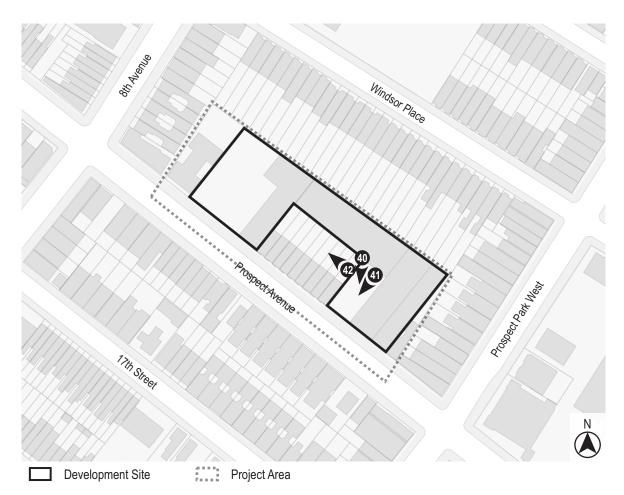
40. View from within the Development Site facing south.



42. View of the rear of the row houses in the Project Area facing northwest from within the Development Site.



41. View from within the Development Site facing southwest.



Urban Cartographics Photographs Taken on April 25, 2023